


FWMA Section 19 Screening Assessment London Borough of Haringey

M01600 20 DG01 | March 2023





DOCUMENT CONTROL

DOCUMENT FILENAME (internal use only)	M01600-20_DG01 Haringey Screening Report_Rev00	
DOCUMENT REFERENCE	M01600-20_DG01	
TITLE	FWMA Section 19 Screening Assessment	
CLIENT	Haringey Council	
CLIENT CONTACT	Pankit Shah	
PROJECT MANAGER	Anthony McCloy	
AUTHOR(S)	Kate Macartney	
BRANCH	BELFAST Mossley Mill, Lower Ground (West), Carnmoney Road North, Newtownabbey BT36 5QA T: +44 (0) 28 9084 8694 W: www.mccloyconsulting.com	

REVISION HISTORY

Rev. Ref.	Date	Prep	Chk	Арр	Amendments	Reason for Issue
00	01/03/2023	KM	AMC	AMC	Original	For Information / Record

DISTRIBUTION

Recipient	Revision					
	1	2	3	4	5	6
FILE	✓					
Pankit Shah	✓					



DISCLAIMER

This document has been prepared solely as a FWMA Section 19 Screening Assessment for Haringey Council at the instruction of the party named in this document control sheet. McCloy Consulting Ltd accepts no responsibility or liability for any use that is made of this document other than for the purposes for which it was originally commissioned and prepared, including by any third party.

The contents and format of this report are subject to copyright owned by McCloy Consulting Ltd save to the extent that copyright has been legally assigned by us to another party or is used by McCloy Consulting Ltd under licence. McCloy Consulting Ltd own the copyright in this report and it may not be copied or used without our prior written agreement for any purpose other than the purpose indicated in this report.

SUSTAINABILITY

As an environmental consultancy, McCloy Consulting takes its responsibility seriously to try to operate in a sustainable way. As part of this, we try to maintain a paperless office and will only provide printed copies of reports and drawings where specifically requested to do so. We encourage end users of this document to think twice before printing a hard copy -please consider whether a digital copy would suffice. If printing is unavoidable, please consider double sided printing. This report (excluding appendices) contains 23 pages of text - that's equivalent to a carbon footprint of approximately 96.6g CO2 when printed single sided.

MAPPING

Maps and figures in this report include OpenStreetMap background mapping licensed under the Open Data Commons Open Database License (ODbL) by the OpenStreetMap Foundation (OSMF). © OpenStreetMap contributors



CONTENTS

1	INT	RODUCTION	1
	1.1	Terms of Reference	1
	1.2	DEFINITION OF FLOODING	1
	1.3	APPROACH TO THE ASSESSMENT	
	1.4	DEFINITION OF CRITERIA FOR RECOMMENDING MORE DETAILED INVESTIGATION	
	1.5	LIMITATIONS OF THE ASSESSMENT.	2
2	STU	DY AREA	3
_	2.1	STUDY LOCATION AND CONTEXT	
	2.2	TOPOGRAPHY	
	2.3	GEOLOGY AND SOILS	
	2.4	WATERCOURSES	
	2.5	FLOOD RISK	
		1 Risk of Flooding from Rivers and Seas	
	2.5.		
2		RVIEW OF THE 17 [™] AUGUST 2022 EVENT	
3		RAINFALL	
	3.1 3. <i>2</i>	GROUNDWATER	
4		ALYSIS OF FLOOD EVENTS	
	4.1	RECORDED INCIDENTS	
5	REC	OMMENDATIONS FOR POTENTIAL DETAILED INVESTIGATION	14
	5.1	SHORTLISTED FLOOD LOCATIONS	14
	5.2	ADDITIONAL LOCATIONS OF NOTE	16
6	COI	NCLUSIONS AND RECOMMENDATIONS	17
	6.1	NEXT STEPS	
	• • •		
	IST O	F TABLES	
	131 0	r IADLES	
		SCHEDULE OF RECORDED HIGHWAY FLOOD INCIDENTS IN HARINGEY	
		SCHEDULE OF RECORDED RESIDENTIAL FLOOD INCIDENTS IN HARINGEY	
		SCHEDULE OF RECORDED BUSINESS FLOOD INCIDENTS IN HARINGEY	
		SCHEDULE OF RECORDED SCHOOL FLOOD INCIDENTS IN HARINGEY	
		SCHEDULE OF OTHER RECORDED FLOOD INCIDENTS IN HARINGEY	
		FLOOD LOCATIONS TRIGGERING SECTION 19	
I A	ABLE 5-2:	REOCCURRING FLOOD LOCATIONS	16
L	IST O	F FIGURES	
Fig	GURE 2-1	MAP OF HARINGEY	3
		TOPOGRAPHY OF LONDON BOROUGH OF HARINGEY	
Fig	GURE 2-3	OVERVIEW OF WATERCOURSES IN HARINGEY AND SURROUNDING AREAS (FROM HARINGEY SFRA)	5
		FLOOD MAP FOR PLANNING	
		SURFACE WATER LONG TERM FLOOD RISK MAP	
		LOCATIONS OF EA RAINFALL GAUGES	
		EA Rain Gauge data, 17 [™] August 2022	
		LOCATIONS OF PERSONAL RAINFALL GAUGES	
Fig	SURE 3-4	Personal rain gauge data, 17 [™] August 2022	9

APPENDICES

APPENDIX A BOREHOLE LOGS



1 INTRODUCTION

1.1 Terms of Reference

This Flood and Water Management Act (FWMA) (2010) Section 19 report was commissioned by Haringey Council in their role as Lead Local Flood Authority (LLFA)in response to a flood event which occurred on 17th August 2022 at various locations across the Haringey Borough.

Some reports of flood relate to leaking roofs or minor ponding of the highway where further detailed investigation is not considered to be warranted. This FWMA Section 19 Screening Assessment acts as an outline assessment to understand whether there are any instances of flooding that would have significant impact on public services or multiple properties which would warrant further detailed investigation.

1.2 Definition of flooding

Section 1 of the Flood and Water Management Act (FWMA) (2010) defines a flood as 'any case where land not normally covered by water becomes covered by water'...

It does not matter for the purposes of subsection (1) whether a flood is caused by:

- Heavy rainfall;
- A river overflowing or its banks being breached;
- A dam overflowing or being breached;
- Tidal waters;
- Groundwater; or
- Anything else (including any combination of factors).

But "flood" does not include

- flood from any part of a sewerage system, unless caused by an increase in the volume of rainwater, entering or affecting the system; or
- a flood caused by a burst water main.

1.3 Approach to the Assessment

Section 19 of the FWMA 2010 which states that:

- 1. On becoming aware of a flood in its area, a lead local flood authority must, to the extent that it considers it necessary or appropriate, investigate
 - a. which risk management authorities have relevant flood risk management functions, and
 - b. whether each of those risk management authorities has exercised, or is proposing to exercise, those functions in response to the flood.
- 2. Where an authority carries out an investigation under subsection (1) it must
 - a. publish the results of its investigation, and
 - b. notify any relevant risk management authorities.

In accordance with the project brief the following activities were undertaken as part of this assessment:

- Assess rainfall data for the 17th August 2022 flood event.
- Collation of available information on the impacts of the 17th August 2022 flood event.
- Identify any locations where more detailed investigation should be undertaken.
- Identify responsible Flood Risk Management Authorities (where evident from the data provided)

This assessment will also indicate (where evident as part of the screening assessment) any flood resilient actions that may be taken to further manage the flood risk in the future. The identification of actions at any particular location does not necessitate the requirement to undertake a further detailed Section 19 investigation at any location where criteria for more detailed investigation is not met.



1.4 Definition of criteria for recommending more detailed investigation

The following criteria have been defined by Haringey against which the reported incidents of flooding will be considered. The following are considered in relation to flooding;

- Residential (Internal)
- Residential (External)
- Highways
- Major Transport Link
- Critical Infrastructure
- Commercial (Internal)
- Designated Sites

Flooding is defined in Section 1.2.

Internal flooding is considered as flows entering the 'living space' of a dwelling (basement or ground level within the property). All other areas within the plot boundary including garages and other buildings even if joined with the property are considered to be external flooding.

Highways are defined by the Highways Act (s.329 (1)):- ""highway maintainable at public expense" means a highway which by virtue of section 36 above or of any other enactment"

This assessment considers;

- a major transport link as all railway stations and railway tracks, a motorway or 'A' road, a road with a designated bus lane or a road defined in the Council's Congestion Strategy as a priority route.
- critical infrastructure as a hospital, an electricity sub-station, a fire or ambulance station, a potable water pumping station or a foul sewage pumping station.
- Designated sites are defined as nationally important heritage features, Grade 1 and 2 listed buildings, Wardown Park registered park and garden and conservation areas.

The following screening criteria have been defined by Haringey against which the reported incidents of flooding will be considered. To warrant a more detailed Section 19 investigation a flood must have:

- caused internal flooding of 10 or more adjacent residential properties;
- flooded 1 or more items of critical infrastructure
- caused internal flooding of a row of shops or 2 or more adjacent business premises
- · caused a major transport link to be impassable or inaccessible
- caused flooding of designated sites

1.5 Limitations of the Assessment

The following project limitations are stated;

- This assessment is not intended to act as a detailed Section 19 investigation and should not be read as such.
- The assessment of the number of properties that flooded during the 17th August 2022 is reliant upon the number of individual properties which confirmed that they were affected by flooding. Therefore this assessment cannot make allowance for properties that may have flooded but have not been reported to Haringey Council (regardless of the reason for non-reporting).
- Any flood mitigation measures identified should be treated as notional (based on best available information) and further detailed consideration will be required prior to any implementation.
- Borehole logs from British Geological Survey (BGS) database have been assessed where available to
 consider potential for presence of groundwater. It is noted that the borehole logs only provide
 information on groundwater levels at a specific point in time and as such, it is not possible to derive
 the potential for groundwater flooding using borehole information alone.



2 STUDY AREA

2.1 Study Location and Context

The London Borough of Haringey is located in North London, bordering six other London Boroughs; Enfield to the north, Waltham Forest to the east, Hackney, Islington, and Camden to the south, and Barnet to the west. Haringey has an area of 3,000 ha and covers Tottenham, Hornsey, Muswell Hill, and Wood Green. It is bounded to the east by the River Lee and a number of reservoirs within the Walthamstow Wetlands. Figure 2-1 below shows the extent of the study area.

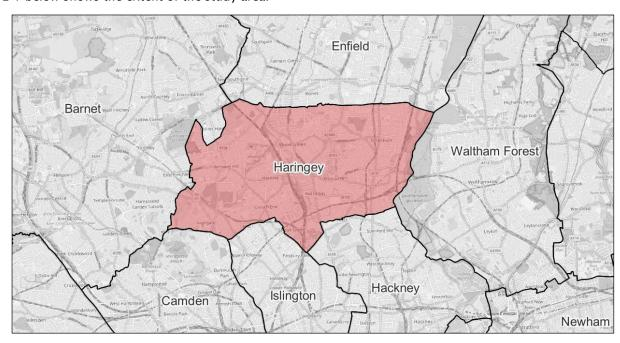


Figure 2-1 Map of Haringey

Haringey is served by a number of strategic roads including the A1 Archway Road, A10 Tottenham High Road, and A105 Green Lanes. It also contains three Underground railway lines and three national rail lines, particularly the Great Northern Route railway line which cuts through the middle of the borough from north to south.

2.2 Topography

Haringey generally falls eastward towards the River Lee. Its highest points are found in the west of the borough in Highgate at c.130m Above Ordnance Datum (AOD) and Muswell Hill (c.105mAOD), while central Haringey ranges from c.16mAOD to c.30mAOD. Land closer to the River Lee ranges from c.7mAOD to c.10mAOD.



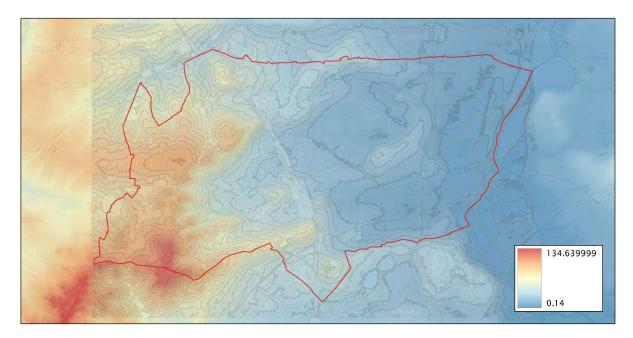


Figure 2-2 Topography of London Borough of Haringey

2.3 Geology and Soils

A review of the BGS superficial geology maps and bedrock geology maps indicates that the geology around Haringey is predominantly London Clay overlain by sands and gravels.

Historic borehole logs at grid references TQ38NW3, TQ39SW3, TQ38NW510, and TQ29SE402 (see Appendix A) identified similar ground conditions generally described as follows:

Made ground (silty clay with fragments of timber, brick rubble, and ballast) was encountered up to 2.0m below ground level (bgl), with London Clay (stiff brown and grey-blue silty clay) encountered beyond that to over 40m bgl.

2.4 Watercourses

Haringey lies within the Thames Catchment and is drained by the River Lee, which flows in a southernly direction along the eastern boundary of the borough.

Haringey's Strategic Flood Risk Assessment (SFRA) details how a number of watercourses within the borough are culverted and commonly described as "lost." The currently known alignment of watercourses within the borough are shown in Figure 2-3 below.



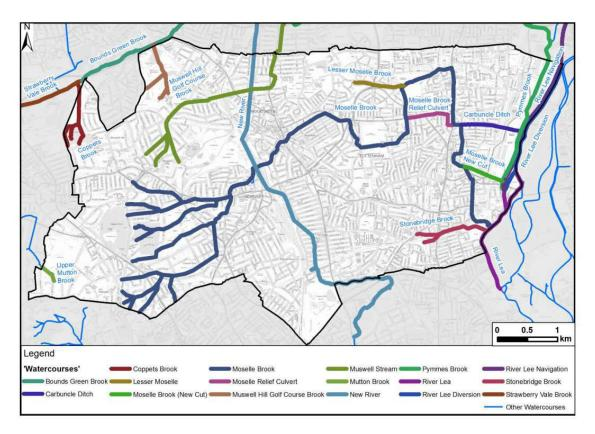


Figure 2-3 Overview of watercourses in Haringey and surrounding areas (from Haringey SFRA)

2.5 Flood Risk

2.5.1 Risk of Flooding from Rivers and Seas

Most of the Haringey area is contained within Flood Zone 1 whereby the annual risk of flooding from rivers or seas is less than 0.1%. Sections of Tottenham in the east of the borough, specifically a section of Lordship Recreation Park and the eastern extents of Bruce Grove and Tottenham Hale, are shown to fall within Flood Zone 2. Flood Zone 2 indicates areas wherein the annual risk of flooding, from either rivers or the sea, is between 0.1 and 1.0%.



Figure 2-4 Flood Map for Planning



2.5.2 Risk of Flooding from Surface Water

The surface water Long-Term Flood Risk Map is shown in figure 2-5. There are areas of high-risk flooding throughout the study area, notably along the A504 Priory Road, the A1080 Turnpike Lane, the A105 High Road, the A109 Bounds Green Road, Park Road, residential areas north of The Roundway, and residential areas north of Seven Sister Road in South Tottenham.

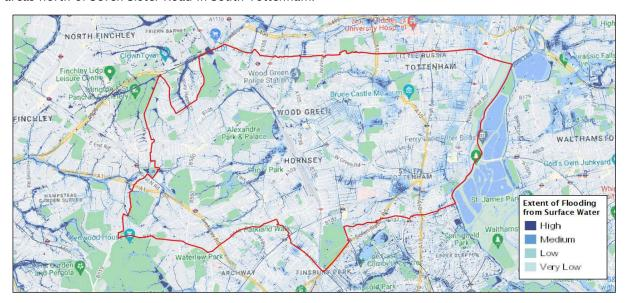


Figure 2-5 Surface Water Long Term Flood Risk Map



3 OVERVIEW OF THE 17[™] AUGUST 2022 EVENT

3.1 Rainfall

At 08:52 on 17th August 2022 the Met Office issued an Amber Warning of Thunderstorm expected between 11:00 and 22:00 that day. The warning covered the East of England, London, and South East England.

Rainfall data was obtained from the EA for review from gauges located in Hornsey (grid reference TQ 31027 89597), Preston (grid reference TQ 18610 87066) and Redbridge (grid reference TQ 41448 88765).

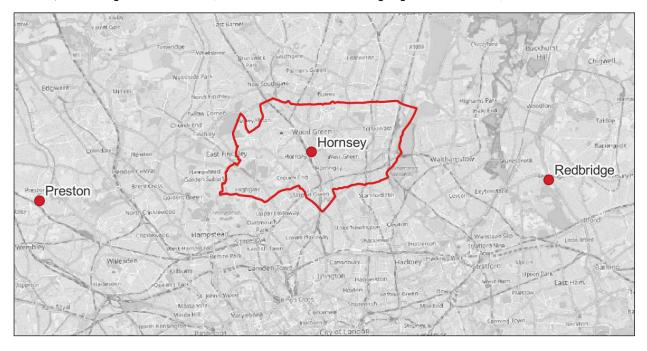


Figure 3-1 Locations of EA Rainfall Gauges

The most significant rainfall was recorded at Redbridge between 14:00pm and 20:00pm, in which time 31mm fell. This rainfall is estimated as a 1 in 3-year return rainfall event based on comparison of data obtained from the Flood Estimation Handbook. A total of 32.6mm was recorded for the whole day at the Redbridge gauge.

The rain gauge at Hornsey recorded 27.4mm over 24hrs, with 22mm of this falling between 14:00pm and 18:30pm. This 22mm rainfall is estimated as a 1 in <2-year return rainfall event.

The rain gauge at Preston recorded 16.8mm over 24hrs, all falling between 14:30pm and 18:00pm. This rainfall is estimated as a 1 in 1.5-year return rainfall event.



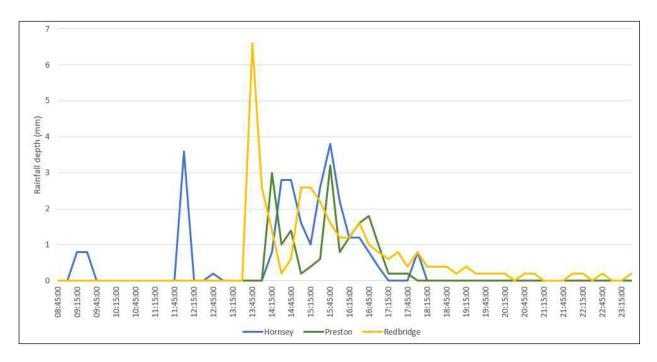


Figure 3-2 EA Rain gauge data, 17th August 2022

The relatively low rainfall return periods recorded at the EA rain gauges is not consistent with the flood reports provided from the area. The distance of the Preston and Redbridge gauges from Haringey mean that the recorded rainfall at these locations is less representative of conditions within Haringey at the time. It is possible that the areas in which the gauges are located in Preston and Redbridge may not have experienced the same intensity of rainfall as Haringey.

A number of privately owned weather stations registered with the Met Office are also located within Haringey, the locations of which are shown in Figure 3-3 below.

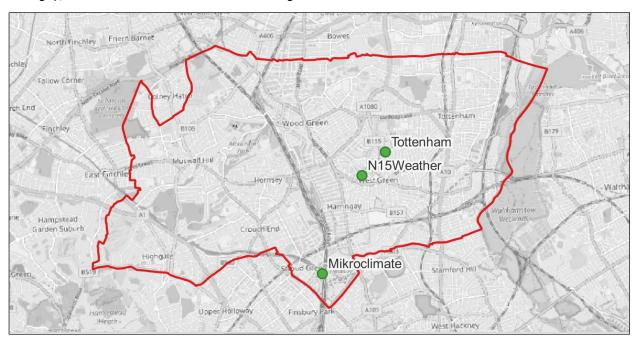


Figure 3-3 Locations of Personal Rainfall Gauges

The most significant rainfall was recorded by the Mikroclimate station in the south of the borough, which recorded 56.3mm falling between 14:15pm and 18:30pm. This rainfall is estimated as a 1 in 36-year return rainfall event.



The N15Weather station recorded 44.4mm falling between 14:15pm and 18:30pm, which is estimated as a 1 in 14-year rainfall event. The Tottenham station recorded 30.1mm falling between 14:30pm and 16:30pm, which is estimated as a 1 in 4-year rainfall event.

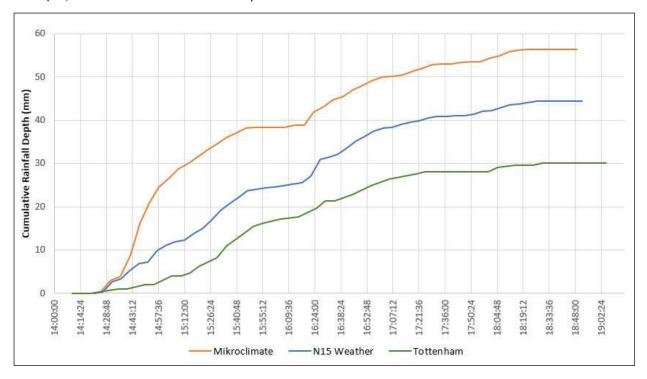


Figure 3-4 Personal rain gauge data, 17th August 2022

The N15Weather and Tottenham stations are both within 2km of the EA rain gauge located in Hornsey, but both stations recorded higher depths of rainfall. The Mikroclimate station is located c.2km south of the EA rain gauge in Hornsey and is noted to have recorded 28.9mm more rainfall depth than the EA gauge. This data indicates that the varying volume of rainfall across the borough on 17th August 2022 may have been higher on average than what the EA gauge in Hornsey recorded.

The data collected would indicate that the rainfall which occurred on the 17th was highly spatially variable. Due to the spatial variance of the rainfall, there is strong potential that the rain gauges did not record the most extreme rainfall patters which occurred across the Borough.

Rainfall return periods of >1 in 14 year and >1 in 36 year are anticipated to give rise to surface water flooding, water course flooding and sewer / high way drainage flooding, depending upon the local capacity and operational status of the drainage network.

3.2 Groundwater

The Strategic Flood Risk Assessment (SFRA) for Haringey notes that Haringey is not considered to be at risk from groundwater flooding.

The Haringey Local Flood Risk Management Strategy (LFRMS) report indicates that the areas with most potential for groundwater flooding to occur at the surface are along the River Lee on the eastern boundary of the borough, and in Tottenham along the culverted Moselle Brook.

18no. incidents of groundwater flooding have been recorded in the LFRMS dated between 2002 and 2009 and located primarily around Tottenham, Muswell Hill, and Wood Green.

Groundwater monitoring data has been provided by the EA Display and Point groundwater station, located at Stroud Green in the south of the borough. Monthly recordings have been provided for the borehole from 04/09/1973 to 13/10/2022, with groundwater levels in relation to ordnance datum provided. The borehole is recorded at 24.61mAOD. The highest groundwater level on record was -12.09mAOD, or 36.7mbgl, recorded on 04/06/2006. The lowest recorded water level was -30.82mAOD, or 55.43mbgl, and was recorded on 03/11/1997. This provides a range of 13.74m.



Though records are missing for the month of August, the groundwater levels on the 11th June preceding the flood event were -14.67mAOD (39.28mbgl). These levels fell to -28.41mAOD (53.02mbgl) by the 09th of September. Neither groundwater level is extreme, with 105 peak groundwater levels higher than June's -14.67mAOD since records began. Based on the records available there is no indication that groundwater levels were above, or close to, ground level at the borehole location (and surrounding areas) during the 17th August event.

It is noted that the data provided is limited to the area near the borehole and whilst it will provide a general indication of ground water levels in the catchment, it does not confirm groundwater levels throughout the Haringey area. In addition, the borehole is not located in an area thought to be most at risk from groundwater flooding. However in the absence of additional borehole monitoring data it is not possible to determine the extent of risk across the catchment.

It is noted that the dispersed nature of flooding would indicate that groundwater flooding was not a primary source of flooding on this date.



4 ANALYSIS OF FLOOD EVENTS

4.1 Recorded Incidents

Haringey Council received a total of 32 reported flood related incidents across the borough in relation to the flooding on 17th August 2022. Tables 4-1 to 4-5 summarise the reports of flooding received by Haringey Council. Each loctaions has been assessed to determine whether they warrant further detailed investigation under Section 19 of FWMA.

Table 4-1: Schedule of recorded Highway flood incidents in Haringey

		Highway Flood Records	
Location	Major transport link / critical infrastructure	Reported Impact	Further Investigation Required (Y/N)
Hampden Road	N	Road completely flooded	N
Park Road	N	Park road near Muswell Hill	N
Maidstone Road	N	Several fountains of water spouting from the tarmac Brownlow road junction with Maidstone road N11	N
Crowland Road	N	Flooding in street (not affecting properties yet)	N
Highgate Spinney, Crescent Road	N	Flooding in roadway due to blocked drain. Not affecting properties.	N
N15 6AG	N	Half a foot of water - carpark and covered footpath	N
N15 6JN	'A' Road	Bus lane and footpath completely flooded	Y
Queens Avenue	N	The drain on cnr of Queens Ave and Tetherdown, N10 is looking like it needs your attention	N
Park Road	N	Major flooding on Park Road at usual location near junction with Muswell Hill	N
N8 OSJ	'A' Road	Surface water at the edge of the road / pavement	Possible
Hampden Road	N	Severe flooding - "water level with the pavement"	N
Antill Road	N	Drains blocked and leaves, hardened soil and refuse at Anthill Road and Hale Gardens	N
Castlewood Road	N	Flooding. Caller advised water levels are knee deep in street	N
Ermine Road	N	Blocked customer and baby in her house - blocked drain	N
Hampden Road	N	Blocked drains flooding street and coming up to customer's house	N
Bounds Green Road	'A' Road	Flooding at the junction of Nightingale Road and Bounds Green Road, completely flooding the cycle land and part of the traffic lane	Y
Park View Road	N	Underpass at the bottom of parkview road blocked with raw sewage	N



Ranelagh Road	N	Flooding in road	N
---------------	---	------------------	---

Table 4-2: Schedule of recorded Residential flood incidents in Haringey

Residential Flood Records			
Location	No. of Properties Internally Flooded	Reported Impact	Further Investigation Required (Y/N)
176 St Ann's Rd	1	None recorded.	N
Wavell House Hillcrest	1	Out of hours emergency job with reference 269287/1 fixed by plumber	N
Larkspur Close Sheltered Housing 1-37 Jellicoe Rd	Unknown	Canal overflowed into lower flats	N*
Vartry Road	1	Water coming from ceiling	N
8 Elm Park Avenue	1	Flooding in street entering premises	N
Hampden Road	1	Water is passing to her property	N
20 Sheldon Avenue	1	Flooding to front garden and property	N
64 Avenue Road	1	Flat 1 Basement on ground floor, sewage is coming through the drains	N

^{*}Notes on Larkspur Close: While this flood location does meet the threshold for triggering Section 19, Larkspur Close is not considered further within this report due to an ongoing flood alleviation scheme to help address flooding issues in this area. The scheme is currently at detailed design stage, to include a detention basin, rain gardens, and permeable paving.

Table 4-3: Schedule of recorded Business flood incidents in Haringey

	Business Flood Records				
Location	No. of Properties Internally Flooded	Reported Impact	Further Investigation Required (Y/N)		
369 Green Lanes (Rakkas restaurant and Manor House Dental Surgery)	2	Flooding from highway through front door	Y		

Table 4-4: Schedule of recorded School flood incidents in Haringey



	School Flood Records				
Location	Critical infrastructure	Reported Impact	Further Investigation Required (Y/N)		
Pavilion Pre- School, Park View Road	N	Leaks in the ceiling	N		
Harris Academy Tottenham, Ashley Road	N	Reception flooded to 4cm	N		

Table 4-5: Schedule of other recorded flood incidents in Haringey

	Other Flood Records				
Location	Critical infrastructure	Reported Impact	Further Investigation Required (Y/N)		
Ferry Lane Estate	N	Flooding to the tow path at the edge of the Ferry Lane Estate	N		
Crouch End Health Centre, Middle Lane	N	Leaks reported	N		
345 White Hart Lane, Tottenham	N	Severe damage – roof collapse	N		



5 RECOMMENDATIONS FOR POTENTIAL DETAILED INVESTIGATION

5.1 Shortlisted Flood Locations

Table 5-1 below lists the flood records which meet thresholds for triggering Section 19. They consist of one example of commercial flooding (internal) and three examples of highway flooding, all of which fall within areas at risk of surface flooding as indicated by EA flood mapping. These flood records warrant formal investigation under Section 19.

Table 5-1: Flood Locations Triggering Section 19

Location	Recorded Impact	Action Taken	Possible Cause
369 Green Lanes (Rakkas restaurant and Manor House Dental Surgery)	Flooding from highway through front door.	Requested highways check nearby gullies/drains. TCM officer to also visit owner.	Unknown
369 Green Lanes - E	A Risk of Flooding from Surface	Water:	
Harris Road Barris	Cavendish Road Burgoyne Road Burgoyne Road Cynnitevite Road Caran Road Ca	Harringay Cruzo Indust Per Industrial P	Extent of Flooding from Surface Water High Medium Low Very Low
Bounds Green Road	Flooding at the junction of Nightingale Road and Bounds Green Road, completely flooding the cycle lane and part of the traffic lane	Blockage cleared due to leaves over gully frame & cover. Gullies also checked bounds green Road opp. imperial road cleaned but not running probably tree root damage, further investigation required.	Blocked gullies and potential drain blockage due to tree root ingress.
Bounds Green Road	- EA Risk of Flooding from Surf	ace Water:	
	boinds Green (42) 27 27 27 27 27 27 27 27 27 27 27 27 27	A109 Ared Court 10 11 Bidling dwordale 10 Court 10 12 12 12 12 12 12 12 12 12 12 12 12 12	Extent of Flooding from Surface Water High Medium Low Very Low



Location	Recorded Impact	Action Taken	Possible Cause
N8 OSJ	Surface water at the edge of the road / pavement	None recorded.	Unknown
N8 OSJ - EA Risl	k of Flooding from Surface Water:	'	
Thoday Page 1	Davents Common Spring and State Stat	Sen Ben Ben Ben Ben Ben Ben Ben Ben Ben B	Extent of Flooding from Surface Water High Medium Low Very Low
N15 6JN	Bus lane and footpath completely flooded	None recorded.	Unknown
N15 6JN – EA Ri	sk of Flooding from Surface Water	r:	
TI was		Totenham Totenham	Extent of Flooding from Surface Water High Medium



5.2 Additional Locations of Note

Table 5-2 below lists recorded flood locations at which previous reports have also identified flooding, however the criteria set out by this assessment for further detailed investigation has not been met. These locations have been noted by Haringey.

Table 5-2: Reoccurring Flood Locations

Location	Recorded Impact	Action Taken	Possible Cause
64 Avenue Road	Flat 1 Basement on ground floor, sewage is coming through the drains	Site attended @ 18:33, Car parked over gully, can't locate owner of vehicle	Sewer flooding
64 Avenue Road -	EA Risk of Flooding from Surface	Water:	
31 Lodge Stanhone Garan Stanhone Gar		5 33 31 29 Lodge	griss Architecture of Flooding rom Surface Water High Medium Low Very Low
Park Road	Major flooding on Park Road at usual location near junction with Muswell Hill	Site attended 18:20 on 17-08- 2022, gullies reported as cleaned and running.	Unknown
Park Road	Park road near Muswell Hill	None reported.	N
Park Road - EA Ris	k of Flooding from Surface Water:		
To the last			extent of Flooding rom Surface Water High



6 CONCLUSIONS AND RECOMMENDATIONS

The flooding that occurred on 17th August 2022 in Haringey was caused by rainfall which has been recorded as ranging from a 1 in 1.5 to a 1 in 36 year rainfall event.

It is noted that the dispersed nature of flooding would indicate that groundwater flooding was not a primary source of flooding on this date. Ground water montoring data obtained did not highlight any groundwater flood risk. Other sources of flood, including surface water, fluvial, highway drainage and sewer incapacity are all considered to have been potential contributors to flood risk during this flood event.

32 calls were made to Haringey Council to report flood locations, of which four met criteria warranting consideration of further investigation under Section 19 of the FWMA. A number of flood reports relate to building failure (eg. leaking roof) and are not considered further. The remaining locations have been considered in terms of a set of screening criteria set out to determine severity and criticiality.

It is noted that the number of properties that actually experienced flooded during the 17th August 2022 rainfall event may have been more extensive than the number reported. This assessment cannot speculate on the number of properties that experienced flooding, as it is based solely on the information made available for the purposes of the study.

The four locations which meet screening criteria as defined within this report are as follows:

- 369 Green Lanes;
- Bounds Green Road;
- Highway at N8 0SJ; and
- Highway at N15 6JN.

Barring the highway at N15 6JN, these locations were also subject to flooding during flood events of August 2021 with mechanism of flood considered (for August 2021 flood) and reported upon with report references M01600-13_DG01 and M01600-15_DG01. Haringey LLFA have advised that no further investigation is considered necessary in these locations at this time.

6.1 Next Steps

The highway at N15 6JN had not previously been identified within previously undertaken Section 19 investigations. This location is located within Critical Drainage Area 4_57 and therefore falls within one of the areas of the borough targeted for cyclic cleansing of gullypots on a frequency of 1-2 times per year depending upon criticality.

The following next steps have been identified for the location of Highway at N15 6JN:

- Haringey have scheduled maintenance of gullypots along this section of highway to coincide with the next round of gully cleansing within the borough.
- Haringey will maintain a watching brief during future instances of high intensity rainfall which
 triggers reports of flooding in the borough to establish whether other mechanisms of flood are
 likely to be influencing this location. Where there are repeat instances of reported flooding at this
 location, Haringey will undertake more detailed investigation.



Appendix A

Borehole Logs

74	29	1
' '	21	/

Drillor	Herbie
Driller	Herble

SMITH & WEBB (DRILLING) LTD BORING RECORD

Site Muswell	B.H. No	1
Client Muswell Hill Golf Club		
Site Address Rhodes Avenue, Muswell Hill, London Locat	ion : 529108, 190	736
Boring Started 30 th April 2012 Boring Completed 16 th May 2012	Level	is.
Dia. of Bore 150mm Cased to 6m b.s with 150mm dia. casing and to	b.s. with	dia. casing
Water struck at: (1) 71m b.s. (2) b.s. (3)	British Geological S b.s. (4)	uneyb.s.
Standing W.L. in bore at 64m on		b.s.
Remarks. 72m of 150mm diameter lining tube installed. Tested. A1. Draw	wdown 0.10.	

	DEP	DEPTH THICKNESS		SAMPLE DETAILS			
	FROM	ТО		NO.	TYPE	DEPTH	
ă.							
Tarmac bricks	Britis Georgical Survey	0.40	0.40	British Geolog	cal Survey		
Timber	0.40	2.00	1.60				
Grey and brown clay	2.00	18.00	16.00				
Brown clay	18.00	36.00	18.00	*	122		
Grey blue clay mudstone	36.00	49.00	13.00				
Hard grey silty clay	49.00	56.00	7.00				
Red green grey clay	56.00	67.50	11.50				
Chalk & flints	67.50	120.00	55.50 120.00		i en e		
Geological Survey	Britian Geological Surve	0	120.00	British Geolo	ical Survey		
			485				
	0						

Page

Name and Number of Shaft or Borehole:

6-in Map Registration No. 18

National Grid Reference

3092.8949

h Georgical S GEOLOGICAL	DESCRIPTION OF STRATA	THICK	NESS	DEPTH	
CLASSIFICATION		Fт	In	FT	IN
	Brought Forwar	d			
¥	Summany of Propless (1906)				
	Hornsey, Hornsey Brewery, Messes, Caffyn, G. Road, 250 yards north of Hornsey Station, G. eastern side of Line, 1898?). London Map 3 N.W. Height above Ordnance Datum, 8 Made and communicated by Messes, Islee.	V.R.,			
sh Geological Survey	Made and communicated by Messrs. ISLER. Lined with 184 feet of tube, 5 inches in diameter Water-level 11 feet down. Supply 1,000 gallons an	hourish Ganin	niral Sun		
ni ocaogisai oarroj	Thicknes	,		7	
	Well [? old], the rest bored	Ft. 5 20 29 112 119			
	[Reading Bods, 27 feet?] Grey mottled clay	121 123 140 146	- 44	\$0	
	[Thanet Dead sand	158 168 280	5	:21	
			853	ł	
th Geological Survey	. British Geological Survey		gical Sunk		
ek Co Bogiest Suppo	Driffiek Continuinal Supra	Driffish Caala	niani Cire	•••••	
sh (200) C	DINON CONTUGUES CONTUG				
7 (553)					
80 db					
/67 KCh				••••••	
7548 Wt. 243082 10,000 9/67 KCN Gp. 807 (5557) (887)					·
143082					
18 Wr.					ļ
7.54					

256 Te 38/23
129

NGRTQ 3087 8956

Hornsey

Allered Caffin, Hornsey Brewey, Clarendon Road 250 gds north of Hornsey Station, G.N.R., lesten side of Line, 1898.

What a communicated by Isler. Setails in Turnary of Frogress, 1906, p. 151.

Warried by N.M. Compless, May 1947. Well diversed.

Depth, agram 500 ft. 0.0. + 20

Visiones. Ou opinione pump som in position and position and position out in position and in position out

niish Geological Surrey

Hornsey. Hornsey Brewery, Messrs. Caffyn, Clarendon Road, 250 yards north of Hornsey Station, G.N.R., eastern side of Line, 1898?). London May 3 N.W. Height above Ordnance Datum, 85 feet.

London Map 3 N.W. Height above Ordnance Datum, 85 feet.

Made and communicated by Messrs. Islan.

Lined with 184 feet of tube, 5 inches in diameter.

Water-level 11 feet down. Supply 1,000 galions an hour.

						Thickness.	Depth
	distribution with a state of the state of th					Ft.	Ft.
Well [? old],	the rest bored		***	***		_	5
	(Yellow clay			6	***	15	20
[London	Yellow clay a	nd sto	ne	•••		9	29
Clay	Blue clay			•••		83	112
	Yellow clay					7	119
	Grey mottled					2	121
[Reading	Sandy clay			***		2	123
Beds,	Dead sand					17	140
27 feet?]	Clay and she		•••			. 6	146
[Thanet	Dead sand	***				12	158
	Black pebble					10	168
Chalk and fi			on a je on koj C	Ole Salie		112	280

جداده



256/129 TO 38/23

256/129

Well
London Clay

Worlwich & Reading Beds (? Intermediate Type) ? 27 0

Thank Sand

Upper Chack

112

5 w to him

3357 8951

Contract Name TOTTENHAM

Borehole No. 3

Sheet 1 of 2

Method of boring Light cable percussion Ground level 17.30 m O.D.

British Geological Sur Stort 18.5.83.

British Geological Sur Finish 18.5.83.

								_
Daily progress	Water levels	In-situ tests	Sam-	Depth (m)	level	Thickness (m)	Description of Strata	Legend
progress	164613	i i i i i i i i i i i i i i i i i i i	Pico	- (///	(m O.D.)		Made	∃ ‱
				0.60	16.70	0.60	Brick rubble, cobbles and gravel Ground	
			U	1.50	15.80	0.90	Firm brown and reddish brown mottled silty CLAY with a trace of claystone and root fibres	
			J	E E F				
eological Surve		0	U		Jeological Sun		British Geological Survey	
			J					
			υ				e e e e e e e e e e e e e e e e e e e	
			J			7.50	Firm to stiff fissured brown silty CLAY with partings of bluish grey silty CLAY and	
			U				pockets of silt and fine silty sand	
eological Surve			J		Geological Sun		British Geological Survey	7
			υ				8	
			J					
			υ		0 20			x
			U	9,00	8.30			* * * * * * * * * * * * * * * * * * *
eological Surve				E British	Geological Sun	Ē	British Geological Survey	====

Notes

Ground level deduced by extrapolation from survey drawings supplied by the Client

Terresearch Limited	Report No.	S.33/642	Appendix 1	Sheet 4
---------------------	------------	----------	------------	---------

Contract N	lame	TOTT	ENHAM				Boreh	ole N	lo.	3	
							Sheet	2	of	2	
Method of bo Diameter	oring		British (Ground lev Start Finish	rel		British (Geological (Survey	_
Daily Water progress levels	100	Sam-	Depth (m)	Reduced level (m O.D.)	Thickness (m)		Descriptio	n of S	Strata		Legen
olical Survey		J		Seological Sun	13.00	Stiff to	, vetv		Geological (
a kal Cunso		n n	Deltisk (Salagias Dun		grey sil of silt pyrites	ty CLA	Y wi aces	th par	rtings ron	
od cal Survey		J		Gological Sun		Claystor	nes	DINISH	Geological S		
og al Survey 1875 Notes		U	20.00	2.70)	Botto	om of I		Geological (Survey	- X
Torrosoa	rch Limite	d	Repo	rt No.	S.33/6	42	App	endix	x 1	She	et 5

GEOLOGICAL SURVEY OF GREAT BRITAIN

RECORD OF SHAFT OR BORE FOR MINERALS

Name of Shaft or Bore given by Geological Survey:

(For Survey use only)

6-inch Map Registered No.

T0395W/3

		. ¶iliam wadana wakaziyaziyinda wali biri
Name and Number given by owner; Months, Wames In	dia Rubber Works	Nat. Grid Reference 3414,9024
For whom made Town or Village ToHenham	County London	1"N.S.Msp 1"O.S.Msp Confidential No. No. or not
Exact site	Attach a tracing from a map, or a sketch-	257
Purpose for which made well	- allega as grounds	
Ground Level at shaft relative to O.D		
Made by	and the state of t	Date of sinking
Information from		Date received
Examined by		and the second of the second o
ediogical survey SPECIMEN	SOURCE SUPPLY NUMBERS AND ADDITIONAL	Aritish Gaological Survey.

(For Survey use only)	British Geningiral Survey	Тніск	INTERS	DEPTH	
GEOLOGICAL CLASSIFICATION	DESCRIPTION OF STRATA	Fr.	m.	Fr.	IN.
	hondon memoir II		1000	251	
Control and the Control and Co	hondon memoir II p.1646 in full			76-50	in
and the second s	TOTTENHAM. Messrs. Warne & Co.'s India-rub	ber Worl	(8,		
	Sunk and communicated by Mr. E. Burron. (Memo	2 7500000			
	Surface-earth and gravel 4.57 Blue [London] Clay 21:34 Green sand 5.51 Coloured [mottled] clay 5.33 [Woolwich and] Live sand with a vein of pebbles	CKNESS.	DEPTH. 15 6 85 2 87 2 93 3	M 457 18-91 18-95	
ological Survey	British Geological Subottom (2-13 of 2-1440) 15-85 Chalk 31-30	52 104	147 (251 -	481 650	
		12112	linnin		
The first of the second				pringlines	
	and the second s		200000		
				and the state of the state of the state of	
					·
	and the second control of the second				ļ
					Li
				armaly and	L
eological Survey	British Geological Survey	- Driightb	livyitát 5	Ter	
		N .			
	TO THE PARTY OF TH	Marine of marking		when the street of the street of the street	