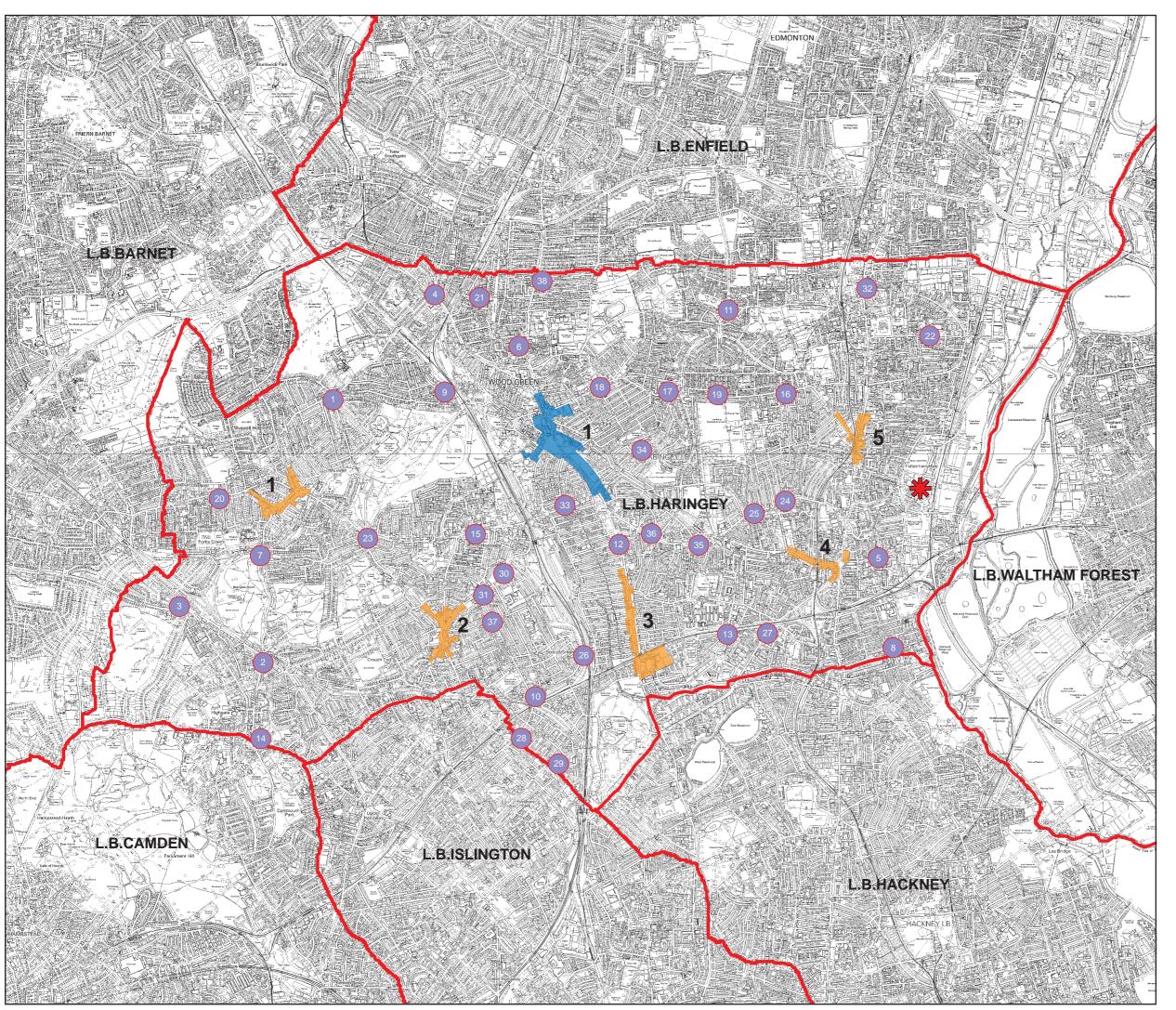
Appendix 11 Plans



Metropolitan Centre

1. Wood Green



District Centres

Muswell Hill
 Crouch End
 Green Lannes
 West Green Road/Seven Sisters
 Bruce Grove/Tottenham High Road

Local Centres



- 1. Alexandra Park Road
 2. Archway Road
 3. Aylmer Parade
 4. Bounds Green
 5. Broad Lane
 6. Commerce Road
 7. Cranley Parade
 8. Craven Park Road
 9. Crescent Road
 10. Ferme Park Road
 11. Great Cambridge Road
 12. Green Lanes
 13. Hermitage Road
 14. Highgate High Street
 15. Hornsey High Street
 16. Lordship Lane East
 17. Lordship Lane Roundway
 18. Lordship Lane Roundway
 18. Lordship Lane Central
 20. Midhurst Parade
 21. Myddleton Road
 22. Park Lane
 23. Park Road/Priory Road
 24. Philip Lane East
 25. Philip Lane East
 26. Quernmore Road
 27. Seven Sisters Road
 28. Stroud Green Road South
 30. Tottenham Lane East
 31. Tottenham Lane East
 31. Tottenham Lane East
 32. Tottenham High Road North
 33. Turnpike Lane
 34. Westbury Avenue
 35. West Green Road Central
 36. West Green Road West
 37. Weston Park
 38. Wood Green High Road North

Tottenham Hale Retail Park





LB Haringey Needs Study Project

Plan 1 **Shopping Centres in London** Borough of Haringey

LB Haringey Client

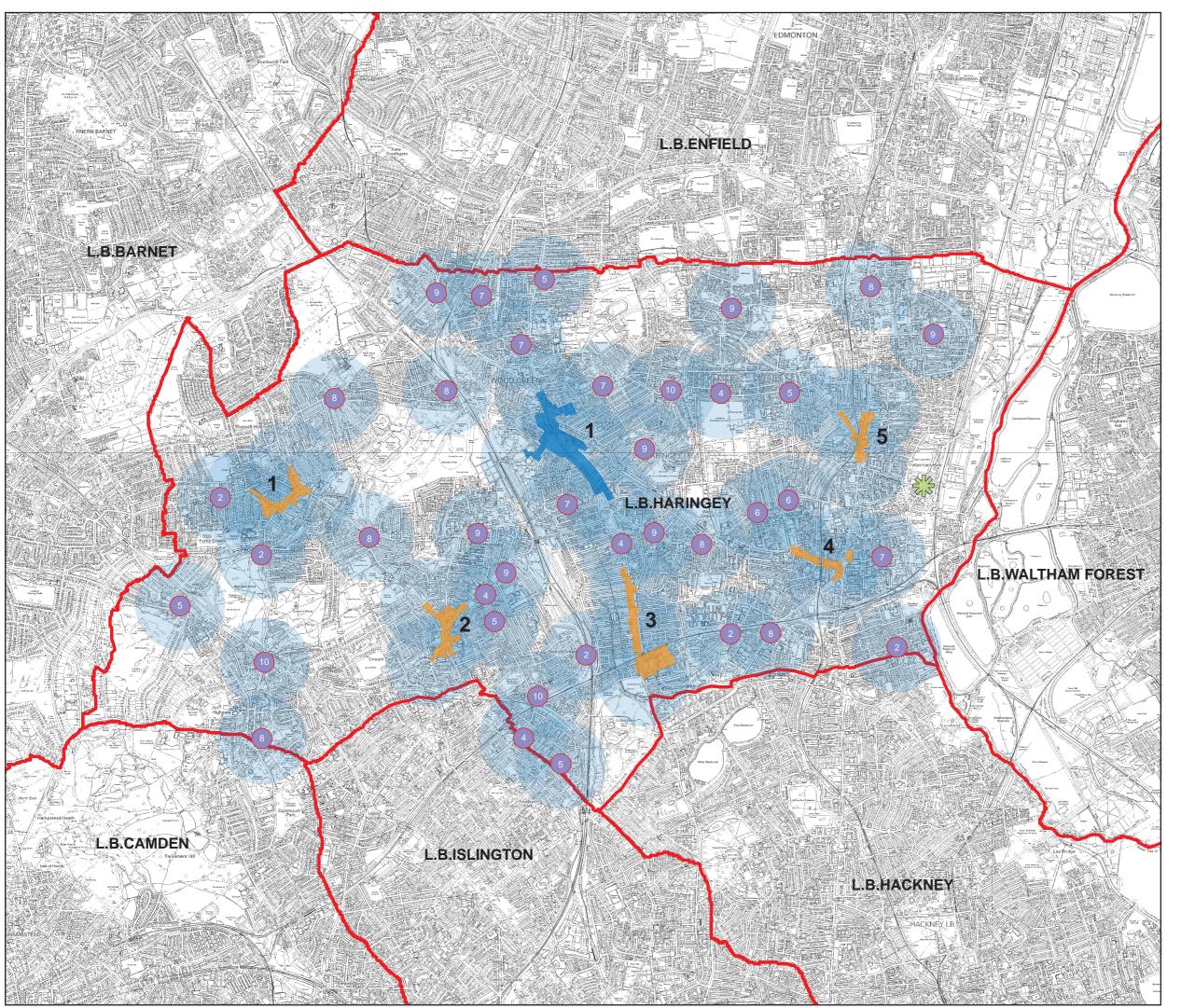
November 2012

NTS @ A3

FP

CL11604-001

IL11604-001



Metropolitan Centre

1. Wood Green



District Centres

Muswell Hill
 Crouch End
 Green Lannes
 West Green Road/Seven Sisters
 Bruce Grove/Tottenham High Road

Tottenham Hale Retail Park



Local Needs Index out of 11 (400m Radius from Centres)



Local Centres Index Score

Cranley Parade
Craven Park Road
Hermitage Road
Midhurst Parade
Quernmore Road
Green Lanes
Lordship Lane Central
Tottenham Lane West
Stroud Green Road North
Aylmer Parade
Lordship Lane East
Stroud Green Road South
Weston Park
Wood Green High Road North
Philip Lane East
Philip Lane East
Philip Lane Bast
Philip Lane West
Lordship Lane Road
Myddleton Road
Broad Lane
Commerce Road
Alexandra Park Road
Crescent Road
Tottenham High Road North
Seven Sisters Road
West Green Road Central
Highgate High Street
Bounds Green
Great Cambridge Road
Hornsey High Street
Park Lane
Tottenham Lane East
Westbury Avenue
West Green Road West
Archway Road
Lordship Lane
Roundway
Turnpike Lane

Local Needs Index:

The Local Needs Index is a rating system of local shopping centres. It scores the extent to which each centre is meeting local residents' needs, based on the provision and choice of shops and services within easy walking distance of their home. The index score is based on a Local Centres provision of the 11 identified key local shops and services, scoring 1 point for each.



Nathaniel Lichfield and Partners

LB Haringey Needs Study

Title	Plan 2 Local Needs Index with 400m Catchment around Centres
Client	LB Haringey

November 2012 NTS @ A3

FP

CL11604-003

IL11604-003





A1

A2

АЗ

A4

A5



Project LD Harringey Retail Study	Project	LB Haringey Retail Study	
-----------------------------------	---------	--------------------------	--

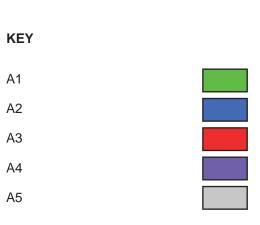
Plan 4 **Crouch End Use Classes**

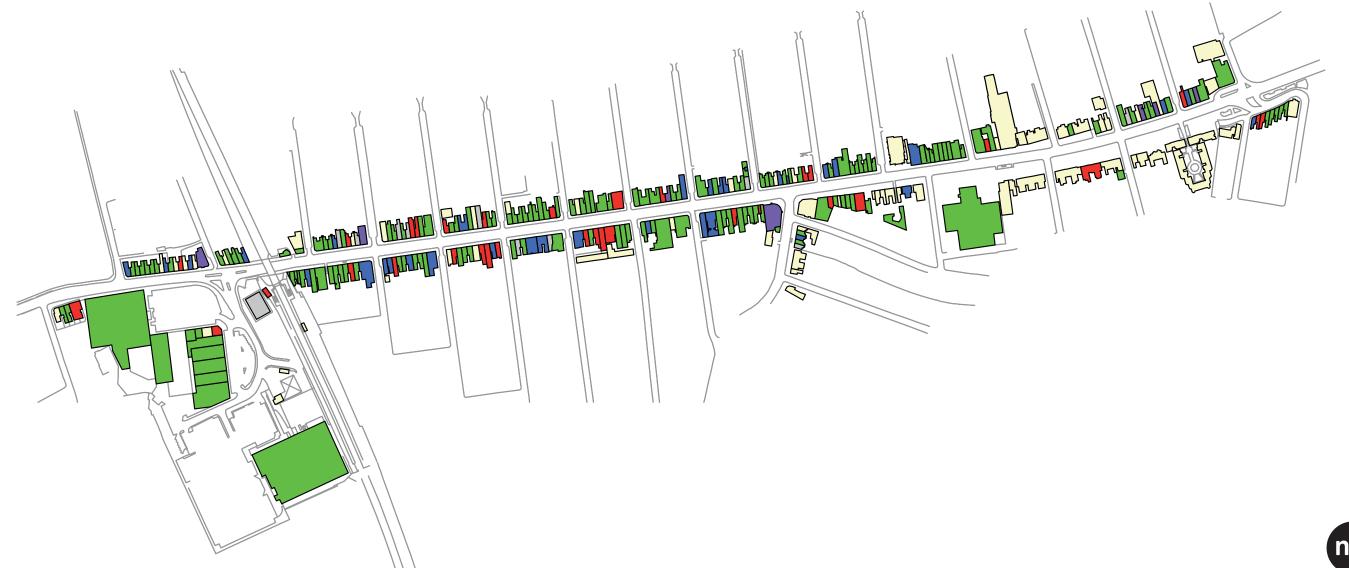
Client	LB Haringey	
Date	November 2012	
Scale	NTS @ A3	N
Drawn by	SW	
Drg. No	IL11604/04-005	

CL11604/04

Based upon Ordnance Survey mapping with the permission of Her Majesty's Stationery Office. © Crown Copyright reserved. Licence number AL50684A









Project	LB Haringey Retail Study		
Title	Plan 6 Harringey Green Lan Use Classes	es	
Client	LB Haringey		
Date	November 2012		
Scale	NTS @ A3		
Drawn by	SW		
Drg. No	IL11604/04-007		
		CL11604/04	



Nathaniel Lichfield & Partners Planning, Design, Economics.

LB Haringey Retail Study

Tottenham Hale Retail Park Use Classes

LB Haringey November 2012 NTS @ A3 IL11604/04-008 Drg. No

CL11604/04

Based upon Ordnance Survey mapping with the permission of Her Majesty's Stationery Office. © Crown Copyright reserved. Licence number AL50684A



- Applications & Appeals
- Climate Change & Sustainability
- Community Engagement
- Daylight & Sunlight
- Economics & Regeneration
- Environmental Assessment
- Expert Evidence
- **H**eritage
- Property Economics
- Q Site Finding & Land Assembly
- Strategy & Appraisal
- Urban Design

Cardiff

029 2043 5880

Leeds

0113 397 1397

London

020 7837 4477

Manchester

0161 837 6130

Newcastle 0191 261 5685

nlpplanning.com